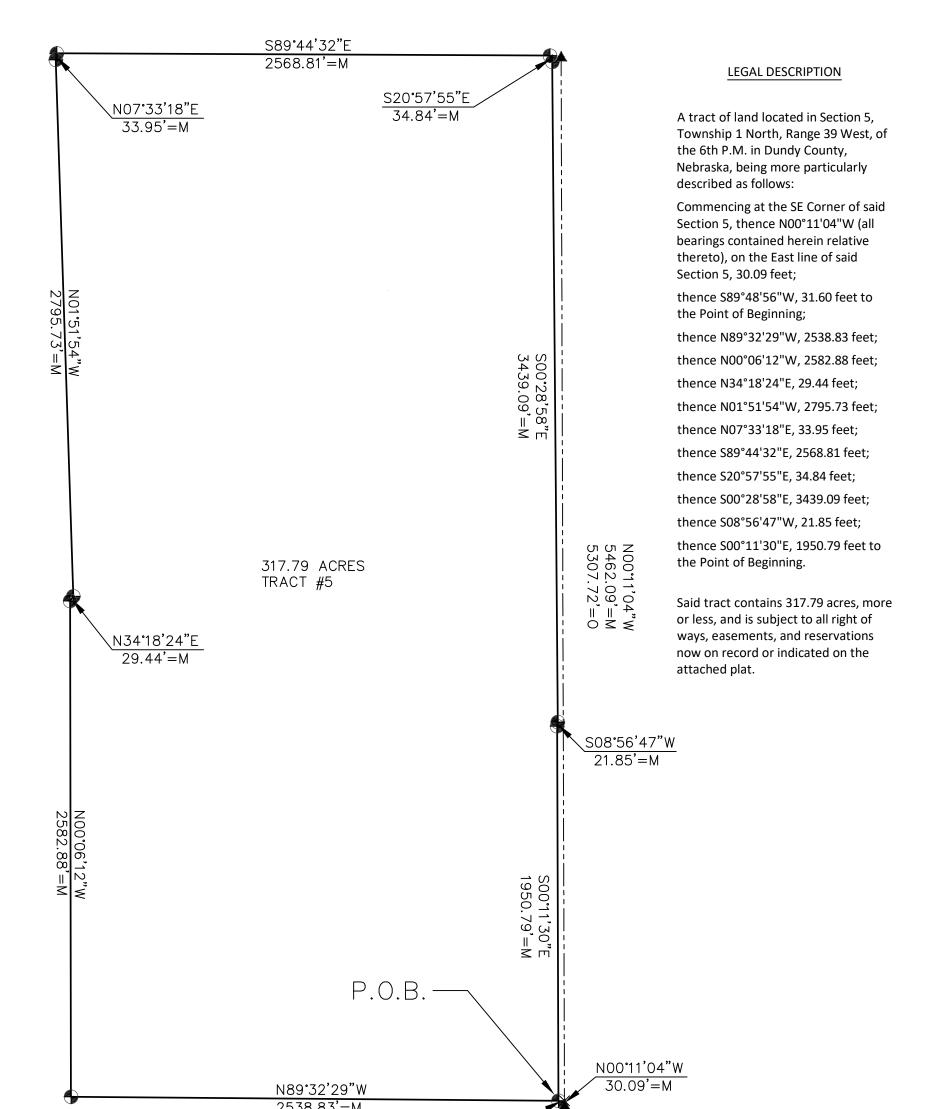
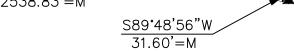
--WILLIAMS #2 SURVEY--

PART OF SECTION 5, TOWNSHIP 1 NORTH, RANGE 39 WEST OF 6TH P.M., DUNDY COUNTY, NEBRASKA

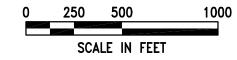




Legend

- ▲ = FOUND SECTION CORNER
- ♣ = SET MAG NAIL & WASHER T.C.F.P.
- \times = CALCULATED POINT
- M = MEASURED DISTANCE
- 0 = GLO DISTANCE

THIS PLAT OF SURVEY DOES NOT CONSTITUTE A TITLE SEARCH BY TERRY FAMILY SURVEYING LLC TO DETERMINE OWNERSHIP, EASEMENTS, OR RIGHTS-OF-WAY.



SURVEYOR'S CERTIFICATE

I, Don D. Terry, Nebraska Registered Land Surveyor No. LS-812, do hereby state that the survey and the referenced Legal Description herein, was performed by myself using known and recorded monuments. All information shown on the above plat is accurate and correct to the best of my knowledge and belief.

Date of Survey: November 24, 2023

T.F.S.

TERRY FAMILY SURVEYING LLC 403 Washington Ave., McCook, NE, 69001 308-737-7752